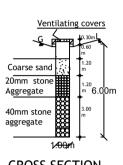
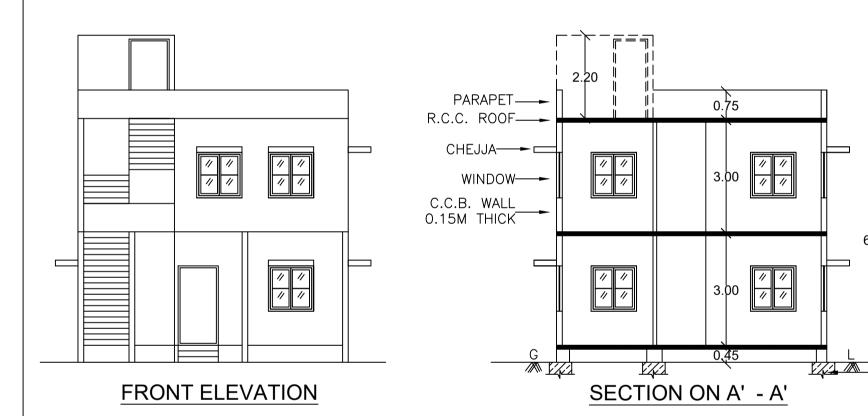
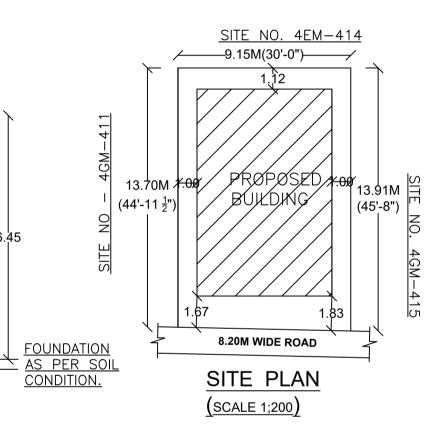


# TERRACE FLOOR PLAN



CROSS SECTION
OF RAIN WATER
HARVESTING
WELL(NOT TO SCALE)





Block :A1 (RESIDENTIAL BUILIDNG)

Floor Name	Total Built Up Area (Sq.mt.)	Deductions (A	rea in Sq.mt.)	Proposed FAR Area (Sq.mt.)	Total FAR Area	Tnmt (No.)	
		StairCase	Parking	Resi.	(Sq.mt.)		
Terrace Floor	13.23	13.23	0.00	0.00	0.00	00	
First Floor	78.16	0.00	0.00	78.16	78.16	01	
Ground Floor	78.16	0.00	32.69	45.47	45.47	01	
Total:	169.55	13.23	32.69	123.63	123.63	02	
Total Number of							
Same Blocks	1						
:							
Total:	169.55	13.23	32.69	123.63	123.63	02	

SCHEDULE OF JOINERY:

BLOCK NAME	NAME			NOS
		0.75	2.10	02
A1 (RESIDENTIAL BUILIDNG)		0.90	2.10	05
A1 (RESIDENTIAL BUILIDNG)				

SCHEDULE OF JOINERY:

	NAME		HEIGHT	NOS
A1 (RESIDENTIAL BUILIDNG)	W2	0.76	1.20	02
A1 (RESIDENTIAL BUILIDNG)	W1	1.20	1.20	11
A1 (RESIDENTIAL BUILIDNG)	W	1.80	1.20	03

UnitBUA Table for Block :A1 (RESIDENTIAL BUILIDNG)

FLOOR	Name	UnitBUA Type	UnitBUA Area	Carpet Area	No. of Rooms	No. of Tenement
GROUND FLOOR PLAN	SPLIT 1	FLAT	45.47	31.96	4	1
FIRST FLOOR PLAN	SPLIT 2	FLAT	78.16	55.99	5	1
Total:	-	-	123.63	87.95	9	2

Block USE/SUBUSE Details

Block Name	Block Use	Block SubUse	Block Structure	Block Land Use Category	
A1 (RESIDENTIAL BUILIDNG)	Residential	Plotted Resi development	Bldg upto 11.5 mt. Ht.	R	

Required Parking(Table 7a)

Block	Type	O. Ibilian	Area	Units		Car		
Name	Type	SubUse	(Sq.mt.)	Reqd.	Prop.	Reqd./Unit	Reqd.	Prop.
A1 (RESIDENTIAL BUILIDNG)	Residential	Plotted Resi development	50 - 225	1	-	1	1	-
	Total :		-	-	-	-	1	2

Parking Check (Table 7b)

Vehicle Type	Re	qd.	Achieved		
	No.	Area (Sq.mt.)	No.	Area (Sq.mt.)	
Car	1	13.75	2	27.50	
Total Car	1	13.75	2	27.50	
TwoWheeler	-	13.75	0	0.00	
Other Parking	-	-	-	5.19	
Total		27.50		32.69	

FAR &Tenement Details

Block	No. of Same Bldg	Total Built Up Area (Sq.mt.)	Deductions (Area in Sq.mt.)		Deductions (Area in Sq.mt.)  StairCase Parking Resi.  Proposed FAR Area (Sq.mt.)  Proposed FAR Area (Sq.mt.)		Tnmt (No.)
A1 (RESIDENTIAL BUILIDNG)	1	169.55	13.23	32.69	123.63	123.63	02
Grand Total:	1	169.55	13.23	32.69	123.63	123.63	2.00

#### Approval Condition:

This Plan Sanction is issued subject to the following conditions :

1. Sanction is accorded for the Residential Building at No: 4GM-413, , 2nd Block, HRBR Layout, BDA Layout, Bangalore, Bangalore.

a).Consist of 1Ground + 1 only.2.Sanction is accorded for Residential use only. The use of the building shall not be deviated to any other use.

3.32.69 area reserved for car parking shall not be converted for any other purpose.4.Development charges towards increasing the capacity of water supply, sanitary and power main has to be paid to BWSSB and BESCOM if any.

5.Necessary ducts for running telephone cables, cubicles at ground level for postal services & space for dumping garbage within the premises shall be provided.6.The applicant shall INSURE all workmen involved in the construction work against any accident

/ untoward incidents arising during the time of construction.

7. The applicant shall not stock any building materials / debris on footpath or on roads or on drains.

The debris shall be removed and transported to near by dumping yard.

8. The applicant shall maintain during construction such barricading as considered necessary to prevent dust, debris & other materials endangering the safety of people / structures etc. in & around the site.

9.The applicant shall plant at least two trees in the premises.10.Permission shall be obtained from forest department for cutting trees before the commencement

of the work.

11.License and approved plans shall be posted in a conspicuous place of the licensed premises. The

building license and the copies of sanctioned plans with specifications shall be mounted on

a frame and displayed and they shall be made available during inspections.

12.If any owner / builder contravenes the provisions of Building Bye-laws and rules in force, the Architect / Engineer / Supervisor will be informed by the Authority in the first instance, warned in the second instance and cancel the registration if the same is repeated for the third time.

13.Technical personnel, applicant or owner as the case may be shall strictly adhere to the duties and responsibilities specified in Schedule - IV (Bye-law No. 3.6) under sub section IV-8 (e) to (k).

14.The building shall be constructed under the supervision of a registered structural engineer.

14. The building shall be constructed under the supervision of a registered structural engineer.

15. On completion of foundation or footings before erection of walls on the foundation and in the case of columnar structure before erecting the columns "COMMENCEMENT CERTIFICATE" shall be obtained.

16. Drinking water supplied by BWSSB should not be used for the construction activity of the building.

17. The applicant shall ensure that the Rain Water Harvesting Structures are provided & maintained in good repair for storage of water for non potable purposes or recharge of ground water at all times having a minimum total capacity mentioned in the Bye-law 32(a).

18.If any owner / builder contravenes the provisions of Building Bye-laws and rules in force, the authority will inform the same to the concerned registered Architect / Engineers / Supervisor in the first instance, warn in the second instance and cancel the registration of the professional if the same is repeated for the third time.

is repeated for the third time.

19.The Builder / Contractor / Professional responsible for supervision of work shall not shall not materially and structurally deviate the construction from the sanctioned plan, without previous approval of the authority. They shall explain to the owner s about the risk involved in contravention of the provisions of the Act, Rules, Bye-laws, Zoning Regulations, Standing Orders and Policy Orders of

20.In case of any false information, misrepresentation of facts, or pending court cases, the plan sanction is deemed cancelled.

Special Condition as per Labour Department of Government of Karnataka vide ADDENDUM (HosadaagiHoodike) Letter No. LD/95/LET/2013, dated: 01-04-2013 :

#### 1.Registration

Board"should be strictly adhered to

Applicant / Builder / Owner / Contractor and the construction workers working in the construction site with the "Karnataka Building and Other Construction workers Welfare

2. The Applicant / Builder / Owner / Contractor should submit the Registration of establishment and list of construction workers engaged at the time of issue of Commencement Certificate. A copy of the same shall also be submitted to the concerned local Engineer in order to inspect the establishment and ensure the registration of establishment and workers working at construction site or work place.

3. The Applicant / Builder / Owner / Contractor shall also inform the changes if any of the list of workers engaged by him.

4.At any point of time No Applicant / Builder / Owner / Contractor shall engage a construction worker in his site or work place who is not registered with the "Karnataka Building and Other Construction workers Welfare Board".

### Note:

1.Accommodation shall be provided for setting up of schools for imparting education to the children of construction workers in the labour camps / construction sites.

2.List of children of workers shall be furnished by the builder / contractor to the Labour Department which is mandatory.

3.Employment of child labour in the construction activities strictly prohibited.4.Obtaining NOC from the Labour Department before commencing the construction work is a must.

5.BBMP will not be responsible for any dispute that may arise in respect of property in question.
6.In case if the documents submitted in respect of property in question is found to be false or fabricated, the plan sanctioned stands cancelled automatically and legal action will be initiated.



169.55

### COLOR INDEX

PLOT BOUNDARY ABUTTING ROAD

PROPOSED WORK (COVERAGE AREA)

EXISTING (To be retained)
EXISTING (To be demolished)

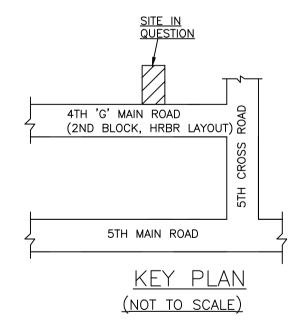
	EVIQUING	(10 be demolished)	_			
ADEA STATEMENT (DDMD)		VERSION NO.: 1.0.10				
AREA STATEMENT (BBMP)		VERSION DATE: 01/11/2018				
PROJECT DETAIL:						
Authority: BBMP		Plot Use: Residential				
Inward_No: BBMP/Ad.Com./EST/1362/19-20		Plot SubUse: Plotted Resi development				
Application Type: Suvarna Parva	•	Land Use Zone: Residential (Main)				
Proposal Type: Building Permissi	on	Plot/Sub Plot No.: No: 4GM-413,				
Nature of Sanction: New		City Survey No.: Agrahara Dasarahalli				
Location: Ring-II		Khata No. (As per Khata Extract): 4GM-4				
Building Line Specified as per Z.F	R: NA	Locality / Street of the property: 2nd Block Bangalore	k, HRBR Layout, BDA Layout,			
Zone: East						
Ward: Ward-029						
Planning District: 217-Kammanah	alli					
AREA DETAILS:			SQ.MT.			
AREA OF PLOT (Minimum)		(A)	126.32			
NET AREA OF PLOT		(A-Deductions)	126.32			
COVERAGE CHECK						
Permissible Covera	• ,	•	94.74			
Proposed Coverag	•	,	78.16			
Achieved Net cove	,	,	78.16			
Balance coverage	area left ( 13.1	3 % )	16.58			
FAR CHECK						
		regulation 2015 ( 1.75 )	221.05			
		d II ( for amalgamated plot - )	0.00			
Allowable TDR Are	,	,	0.00			
Premium FAR for F		act Zone ( - )	0.00			
Total Perm. FAR a	rea(1.75)		221.05			
Residential FAR (1	00.00%)		123.63			
Proposed FAR Are			123.63			
Achieved Net FAR	, ,		123.63			
Balance FAR Area	(0.77)		97.42			
BUILT UP AREA CHECK						
Proposed BuiltUp A	Area		169.55			

#### Approval Date: 01/20/2020 3:33:13 PM

Achieved BuiltUp Area

## Payment Details

Sr No.	Challan Number	Receipt Number	Amount (INR)	Payment Mode	Transaction Number	Payment Date	Remark
1	BBMP/35423/CH/19-20	BBMP/35423/CH/19-20	1136	Online	9642391457	01/09/2020 10:19:49 AM	-
	No.		Amount (INR)	Remark			
	1	Sc	1136	-			



The plans are approved in accordance with the acceptance for approval by the Assistant Director of town planning (EAST\_\_\_\_\_) on date:20/01/2020\_\_\_\_\_ vide lp number:BBMP/Ad.Com./FST/1362/19-20\_\_\_\_\_ subject to terms and conditions laid down along with this building plan approval.

Name : CHANDAN KUMAR ASWATHAIAH
Designation : Assistant Director Town Planning (ADTP)
Organization : BRUHAT BANGALORE MAHANAGARA
PALIKE

Date: 29-Jan-2020 11: 52:06

Validity of this approval is two years from the date of issue.


ASSISTANT DIRECTOR OF TOWN PLANNING (EAST

BHRUHAT BENGALURU MAHANAGARA PALIKE

OWNER / GPA HOLDER'S SIGNATURE

OWNER'S ADDRESS WITH ID NUMBER & CONTACT NUMBER: S.R.VINCENT No: 4GM-413, 2nd Block, HRBR Layout, BDA Layout, BDA Layout, BDA Layout, BDA Layout, BDA Layout, BDA Layout, Bangalore

ARCHITECT/ENGINEER
/SUPERVISOR 'S SIGNATURE
- Rakesh Gowda R 4009/C, 1st A Main Road,
B-Block, 2nd Stage, Subramanya Nagar
, Bangalore-560021, Mob:6361862394.
BCC/BL-3.6/E:3854/2013-14



PROJECT TITLE:
PLAN SHOWING THE, PROPOSED RESIDENTIAL
BUILDING, AT SITE NO - 4GM-413,
2ND BLOCK, HRBR LAYOUT, BDA LAYOUT,
WARD NO - 29,BANGALORE,
PID NO.89-398-4GM-413.

DRAWING TITLE: 884700909-08-01-2020 04-42-43\$ \$VINCENT

04-42-43\$\_\$VINCENT S R

SHEET NO: 1 2